



Draft! This walk is under construction.

Robertsbridge to Uckfield walk

to do

Length 38km (23.6 miles)

OS Maps OS Landranger 199, 198 (small west section Uckfield); Explorer EX123 (OL25), EX124

Toughness 3 out of 10.

Walk Notes A linear walk

This walk is recommended only for those who are (or are accompanied by someone) reasonably proficient at map reading.

In summer certain sections of the route past Wood's Corner can become fairly overgrown.

This is the first walk of a series of 5 walks from east to west Sussex. The others are:

- 432. Uckfield to Pease Pottage
- 433. Pease Pottage to Steyning
- 434. Steyning to Cocking
- 435. Cocking to South Harting

Split the walk It is fairly straightforward to split the main walk into two sections.

- First section: From Robertsbridge to The Runt In Tun PH, Heathfield (23½km)
- Second section: From The Runt In Tun PH, Heathfield to Uckfield (14.6km)

Walk Options **Starting at Heathfield**

Catch the 51 bus from Tunbridge Wells station* to The Runt-In-Tun PH to pick up the main walk to Uckfield (14½km)

Ending at Heathfield

A convenient ending just over half way (23½km) into the walk at The Runt-In-Tun PH for the 51 bus to Tunbridge Wells

Ending at Blackboys

Finish 6½km from the end of the walk at Uckfield. 29A bus from Framfield Road, Blackboys TN22 5LR to Uckfield.

Transport Trains go from London Charing Cross to Robertsbridge, journey time just over an hour.

Suggested Train: Take the train nearest to 9.10am.

Return train from Uckfield to London Bridge, journey time just over an hour.

Starting at Heathfield: Catch the [51 bus from the main entrance to Tunbridge Wells station](#) on Mount Pleasant Road to The Runt In Tun PH, Heathfield TN21 0DJ. (45 mins)

Finishing at Heathfield after 23½km: [51 bus from The Runt In Tun, Heathfield](#) to Tunbridge Wells (45 mins) to connect with the train to London Charing Cross. (The bus stop is Maynard's Green, opposite to the Runt In Tun PH)

Finishing at Blackboys after 31½km: [29A bus from Framfield Road, Blackboys](#) to Uckfield (20 mins). (The bus stop is on the south side of Framfield Road, west of Gun Road / School Lane cross road.)

Lunch and Tea [The Swan Inn](#), Wood's Corner, Heathfield TN21 9LB [01424 838242](#). Located 11.7km from the start of the walk.

[The Half Moon Inn](#), Cade Street, Heathfield TN21 9BS [01435 868646](#). Located 20.6km from the start of the walk. (300m off route. On crossing of B2096 at TQ 607 209, turn right for 300m.)

[The Star Inn](#), Church St, Old Heathfield, Heathfield TN21 9AH [01435 863570](#). Located 21.6km from the start of the walk.

[The Runt In Tun](#), Heathfield TN21 0DJ [01435 864284](#). Located 23.7km from the start of the walk.

[The Star Inn](#), Whitehouse Ln, Waldron, Heathfield TN21 0RA [01435 812495](#). Located 27.6km from the start of the walk.

[The Blackboys Inn](#), Lewes Road, Blackboys, Uckfield TN22 5LG [01825 890283](#). Located 6.9km from the end of the walk. (7.5km from the Runt In Tun PH)

Help Us! After the walk, please leave a [comment](#), it really helps. Thanks!

You can also upload photos to the [SWC Group on Flickr](#) ([upload your photos](#)) and [videos to](#) [Youtube](#). This walk's tags are:

By Car **Start** TN32 5DJ **Finish** TN22 1HS

Help National Rail: 03457 48 49 50 • Traveline (bus times): 0871 200 22 33 (12p/min) • TFL (London) : 0343 222 1234

Version Jul-24 [DAC](#)

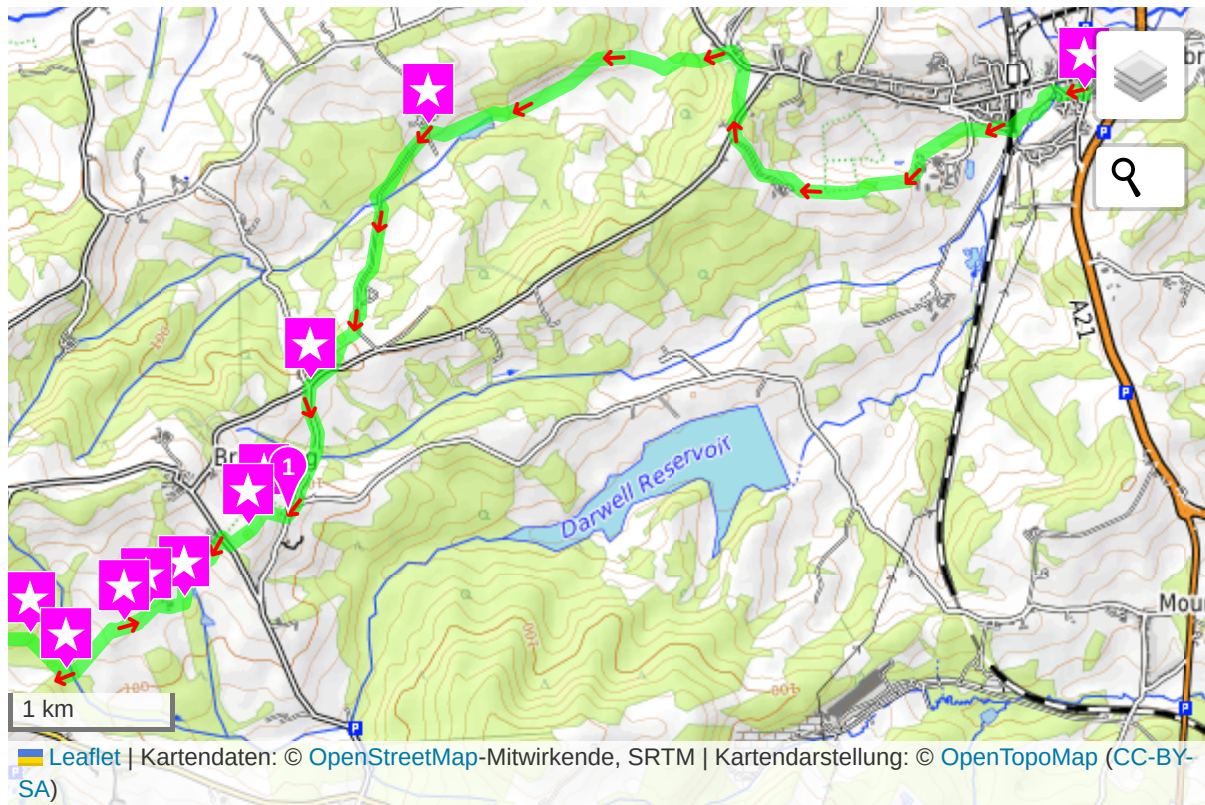
Copyright © [Saturday Walkers Club](#). All Rights Reserved. No commercial use. No copying. No derivatives. Free with attribution for one time non-commercial use only. www.walkingclub.org.uk/site/license.shtml

Walk Directions

OpenStreetMap (not OS) mapping is used in the PDF for licence reasons.

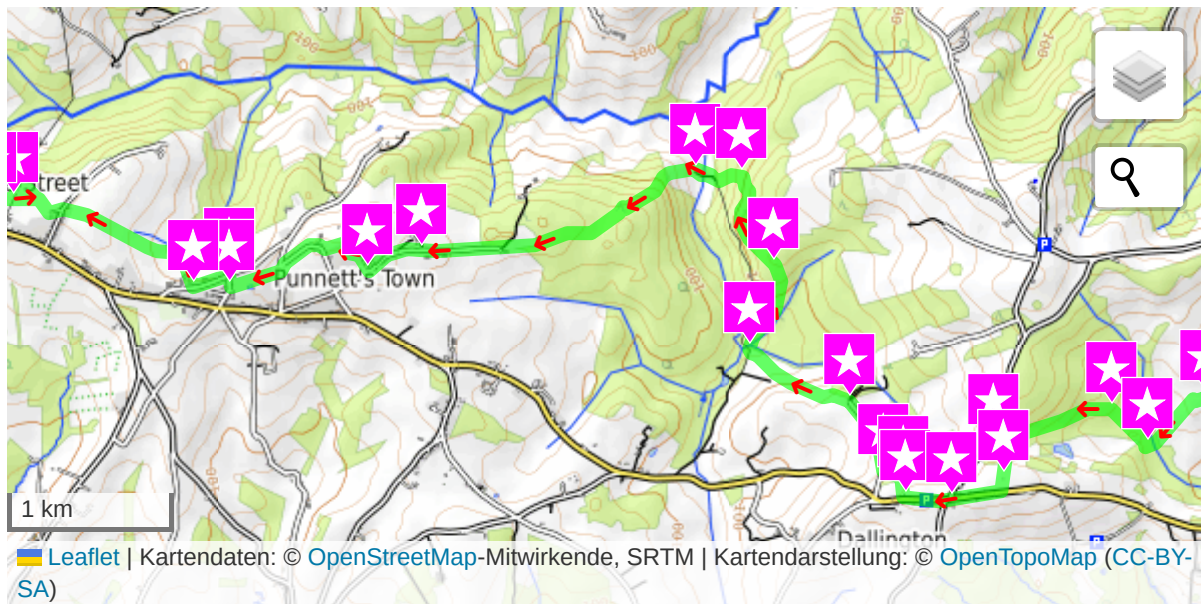
- For the first 9km - can refer to the SWC 222 walk directions
- **[1]** *Turn right* up a shingle driveway, 300°
- **[2]** *Turn left* over a stile, 220°
- **[3]** *Turn left* (to leave 222 directions)
- **[4]** *Turn right* at a path T-junction.
- **[5]** *Turn left* down a permissive bridleway.
- **[6]** At a FP post by a road *Turn sharp left*.

Map 1

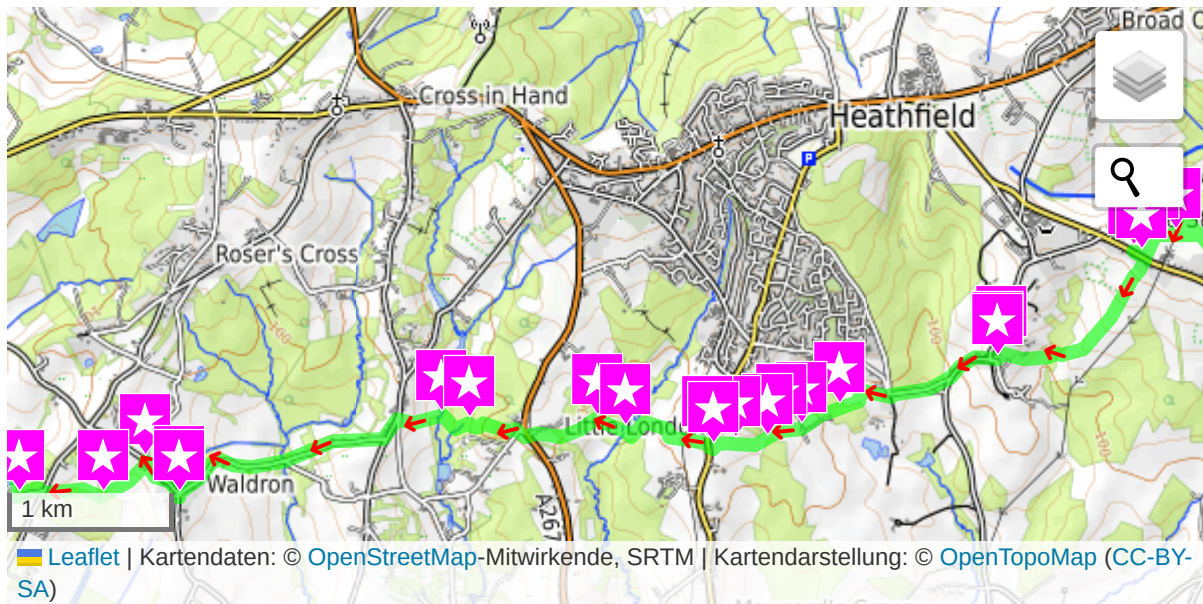


- **[7]** *Turn right* and in 10m go to the right of a garage to continue along an enclosed FP.
- **[8]** Come out to a lane and turn right.

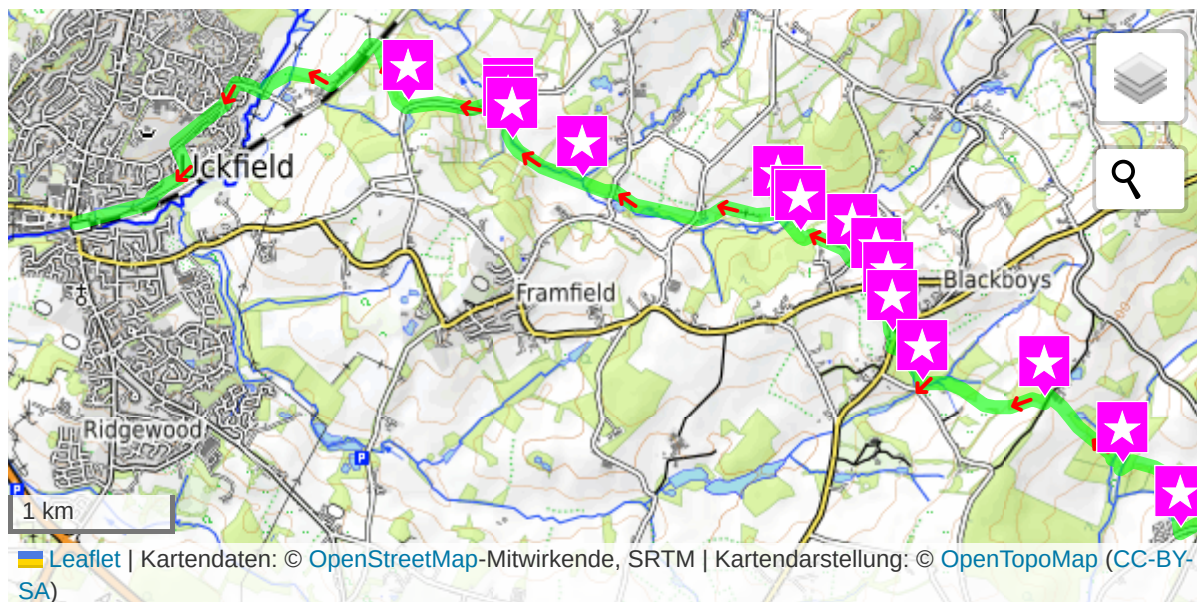
Map 2



Map 3



Map 4



© Saturday Walkers Club. All Rights Reserved. No commercial use. No copying. No derivatives. Free with attribution for one time non-commercial use only.
www.walkingclub.org.uk/site/license.shtml

saturdaywalkers@walkingclub.org.uk

No warranty, use at your own risk!

Saturday Walkers Club © 2024