

Draft! This walk is under construction.

Uckfield to Pease Pottage walk

to do

Length	36.5km (22.7	' miles)
--------	--------------	----------

OS Landranger 198; Explorer OL34 (was 134), 135 (majority of the walk) OS Maps

Toughnes 3 out of 10. S

Walk **Notes**

A linear walk

This walk is recommended only for those who are (or are accompanied by someone) reasonably proficient at map reading.

This is the second walk of a series of 5 walks from east to west Sussex. The others are:

- 431. Robertsbridge to Uckfield
- 433. Pease Pottage to Steyning
- 434. Steyning to Cocking
- 435. Cocking to South Harting

Split the walk

It is fairly straightforward to split the main walk into two sections.

- First section: From Uckfield to Horsted Keynes (15½km)
- Second section: From Horsted Keynes to Pease Pottage (21km)

Walk **Options**

Starting at Horsted Keynes

Catch the 270 bus from Perrymount Road by Haywards Heath station (or the other direction from East Grinstead station) to The Green, Horsted Keynes to pick up the main walk to Pease Pottage (21km)

Ending at Horsted Keynes

A convenient exit (15½km) into the walk at Horsted Keynes for the 270 bus to Haywards Heath station (or the other direction to East Grinstead station).

Ending at Balcombe station

Cuts the length of the walk by 6.7km to 29.8km

Starting or ending at Ardingly

Catch the less frequent 272 bus between Ardingly and Haywards Heath or the other direction between Ardingly and Three Bridges station. (Uckfield to Ardingly: 21.2km; Ardingly to Pease Pottage: 15.3km)

Transport

Trains go from London Bridge to Uckfield, journey time just over an hour.

Suggested Train: Take the train nearest to 9.10am.

Return from Pease Pottage Woodgate by the frequent 20 bus (24 hour service) to Three Bridges station (~25 mins), Gatwick (~30 mins) or Horley Station (~40 mins) for train services to London.

Starting / ending at Horsted Keynes: Catch the 270 bus to / from Perrymount Road by Haywards Heath station (~20 mins) or to / from East Grinstead station (~30 mins).

Starting / ending at Ardingly: Infrequent (no Sunday service) 272 bus to / from Perrymount Road by Haywards Heath station (\sim 15 mins) or to / from Three Bridges station (\sim 35 mins).

Finishing at Balcombe station for train services to London.

Lunch and Tea

The Griffin Inn, Fletching, Uckfield TN22 3SS 01825 722890 . Located 8.5km from the start of the walk.

The Crown Inn, Station Rd, The Green, Horsted Keynes RH17 7AW 01825 791609. Located 15.5km from the start of the walk.

The Green Man, The Green, Horsted Keynes RH17 7AS 01825 790656. Located 15.5km from the start of the walk.

The Ardingly Inn, Street Ln, Ardingly RH17 6UA 01444 221656. Located 21.2km from the start of the walk.

The Black Swan, Old Brighton Road, Pease Pottage RH11 9AJ 01293 612261. Located at the end of the walk.

Help Us!

After the walk, please leave a comment, it really helps. Thanks!

You can also upload photos to the ●● SWC Group on Flickr (upload your photos) and videos to ▶ Youtube. This walk's tags are:

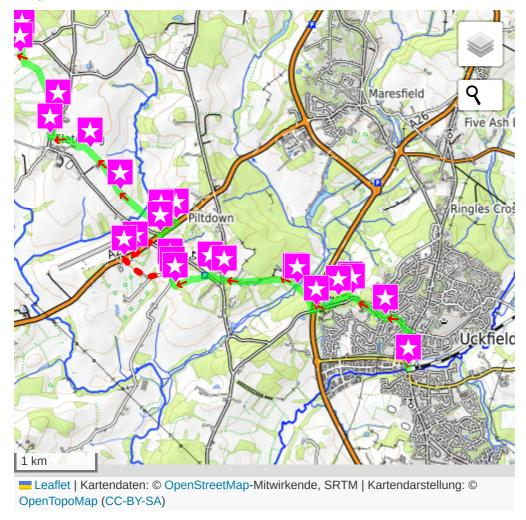
By Car	Start TN22 1HS Finish Pease Pottage, Crawley, East Sussex, RH11 94	
Help	National Rail: 03457 48 49 50 • Traveline (bus times): 0871 200 22 33 (12p/min) • TFL (London) : 0343 222 1234	
Version	Aug-24 DAC	
Copyright	© Saturday Walkers Club. All Rights Reserved. No commercial use. No copying. No derivatives. Free with attribution for one time non-commercial use only. www.walkingclub.org.uk/site/license.shtml	

Walk Directions

OpenStreetMap (not OS) mapping is used in the PDF for licence reasons.

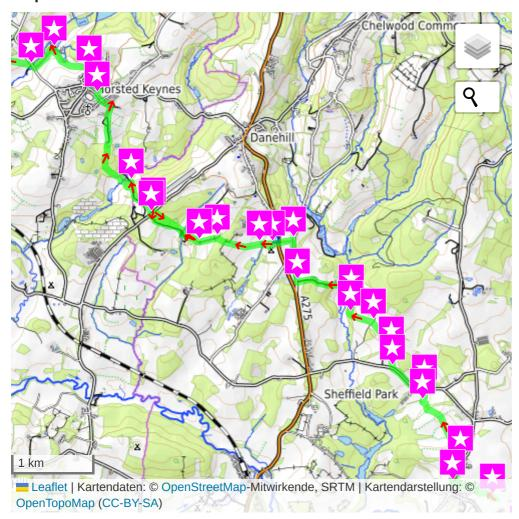
• **[1]** *Text for* one, 300°

Map 1

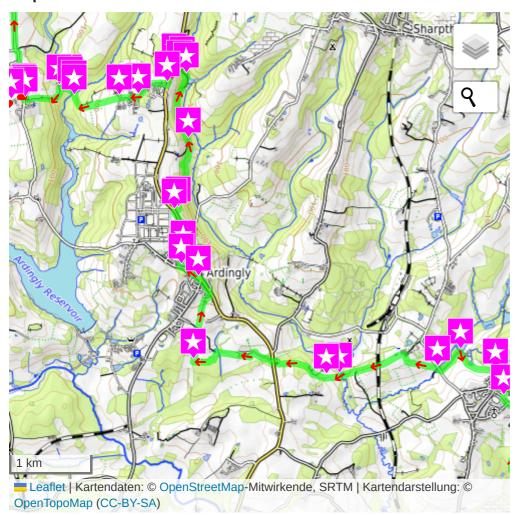


- [2] *Text* for two.
- [3] Text for three.

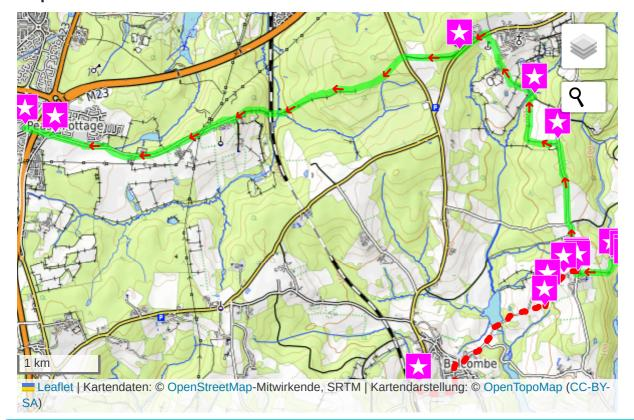
Map 2



Мар 3



Map 4



© Saturday Walkers Club. All Rights Reserved. No commercial use. No copying. No derivatives. Free with attribution for one time non-commercial use only. www.walkingclub.org.uk/site/license.shtml

saturdaywalkers@walkingclub.org.uk

No warranty, use at your own risk!

Saturday Walkers Club © 2024